





INTEGRATED LAND POLICY IMPLEMENTATION CROSS MINISTERIAL COORDINATION AND BARRIERS TO SECURING LAND RIGHTS FOR DEVELOPMENT 14 May 2024



This panel is made possible by the support of the American People through the United States Agency for International Development (USAID). The contents are the sole responsibility of the panelists and do not necessarily reflect the views of USAID or the United States Government.



Panelists

Matt Sommerville, Chief of Party, Integrated Land & Resource Governance (ILRG), Tetra Tech

Emmanuel Tembo, Project Manager, National Land Titling Program, Ministry of Lands, Zambia

Patson Phiri, Assistant Director, Physical Planning, Ministry of Local Government & Rural Development, Zambia

Hilary Kamela, Deputy Director of Planning, Lilongwe City Council, Malawi

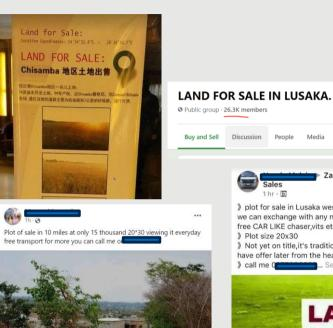
Eunice Kaipsya, Team Lead, Land Reform Implementation Unit, Ministry of Lands, Malawi

Robins Lukasi, Commissioner for Physical Planning, Ministry of Lands, Malawi

Lusaka land market is dynamic and informal



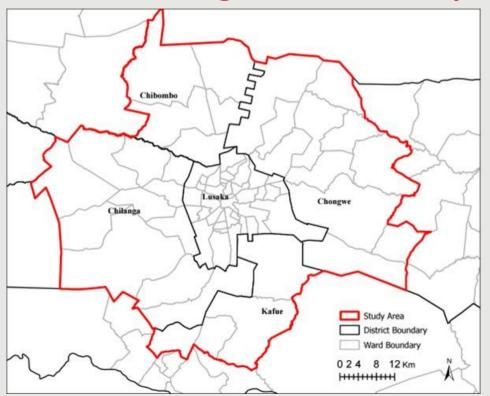






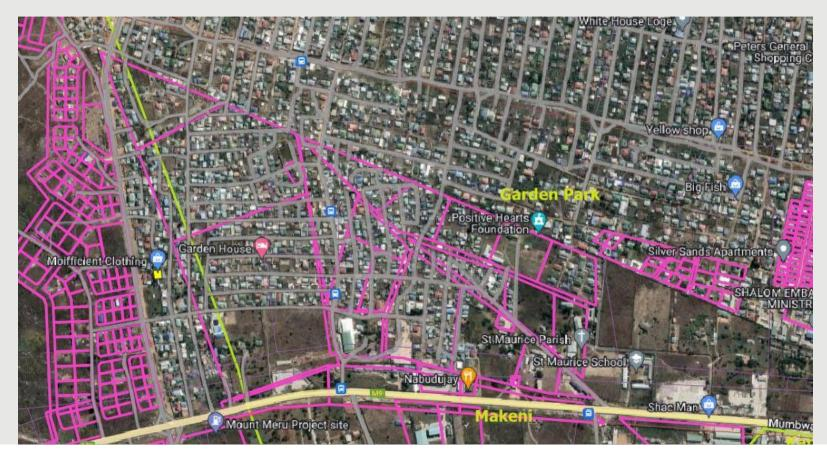


Proposed boundary for Lusaka Comprehensive Regional Development Plan



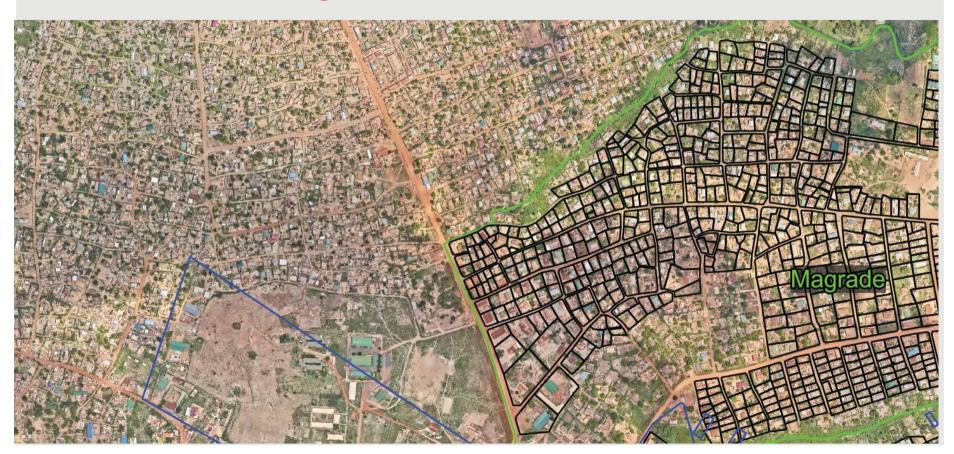


Peri-urban small-holdings with squatting

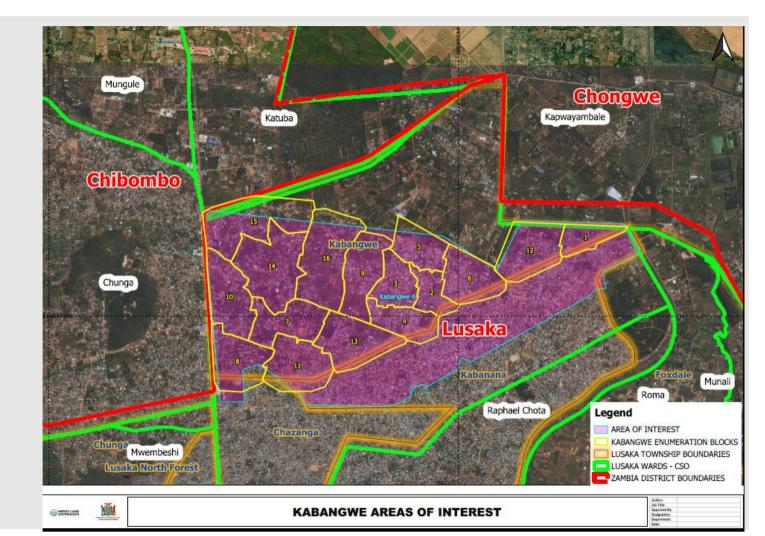




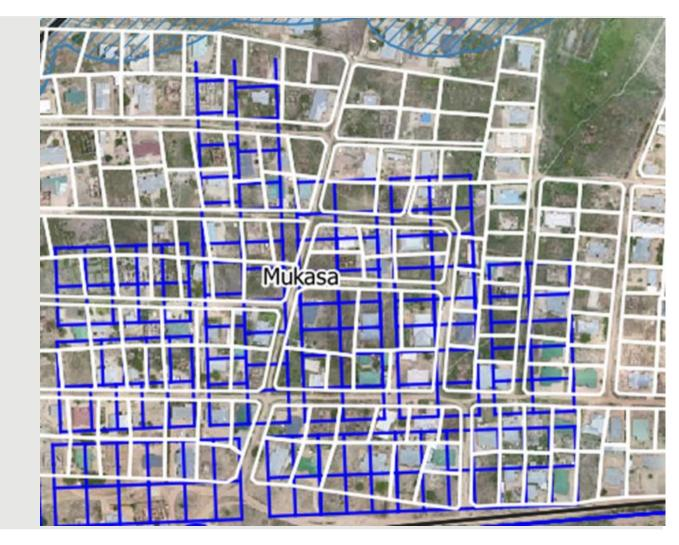
Urban/rural fringe



Former customary land (in purple) on the urban fringe




Planned (in blue) Built (in white)





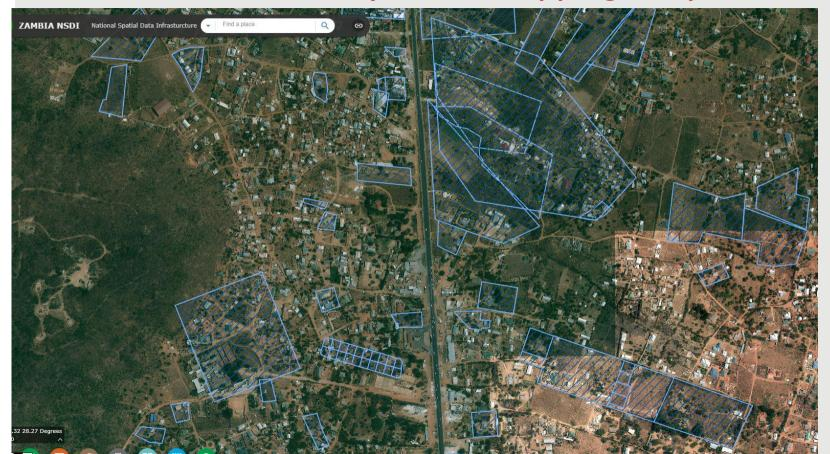
Replanning settled land





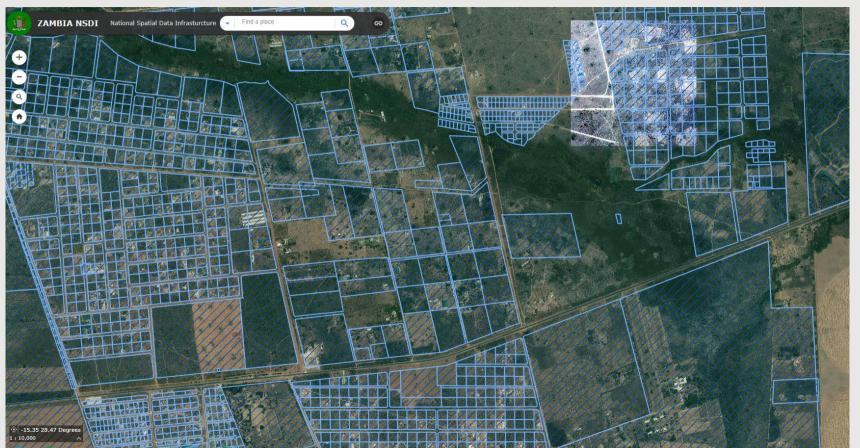
Peri-urban cadastral layers overlapping / unplanned





Subdivision of large farms (high income)







Large farms are selling off land and subdividing



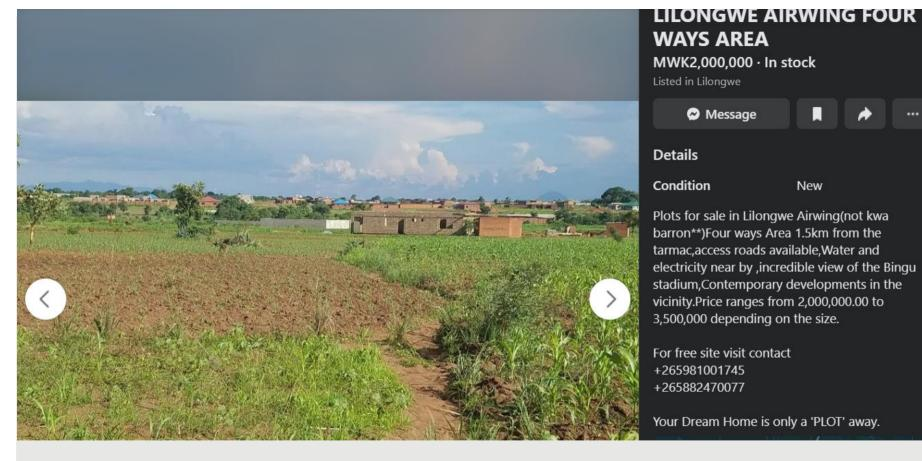
Plots are ubiquitous, but without public services











Estate Agents facilitating agricultural land subdivisions

Conflicting land uses:



Up-market houses developed next to a chicken farm



Urban expansion demand for land



Regularization is underway in peri-urban Lilongwe



